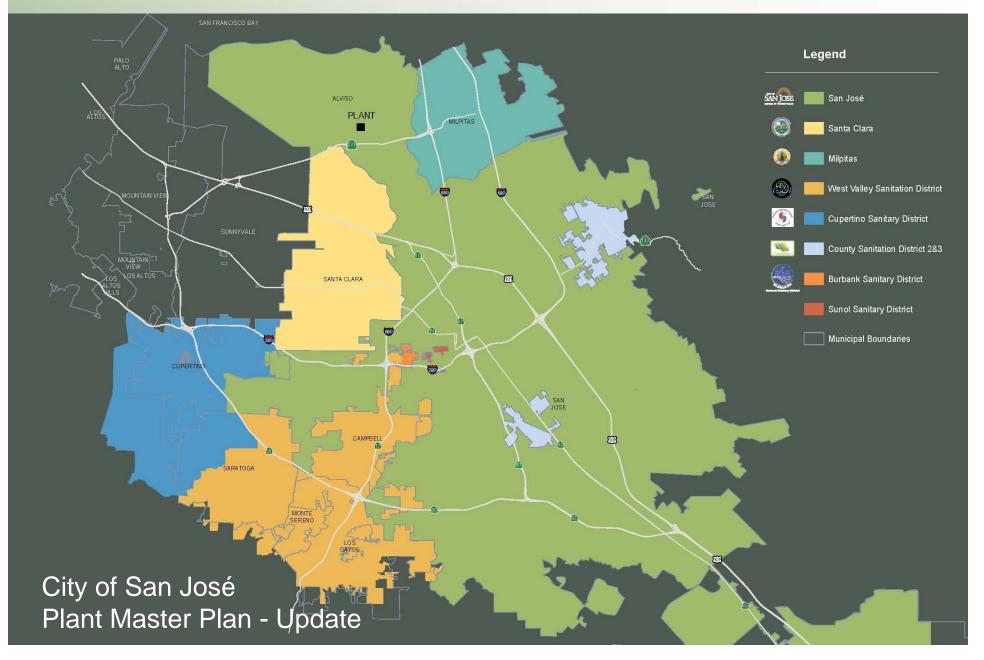
SJ/SC Water Pollution Control Plant Master Plan CAG Update – Nov 1, 2008







Plant Service Area



Plant Facilities and Bufferlands



Plant Habitat

d: USDA NAIP Aerial 2005 Pond A18 Pond A16 **Drying Beds**

What is the Plant Master Plan?

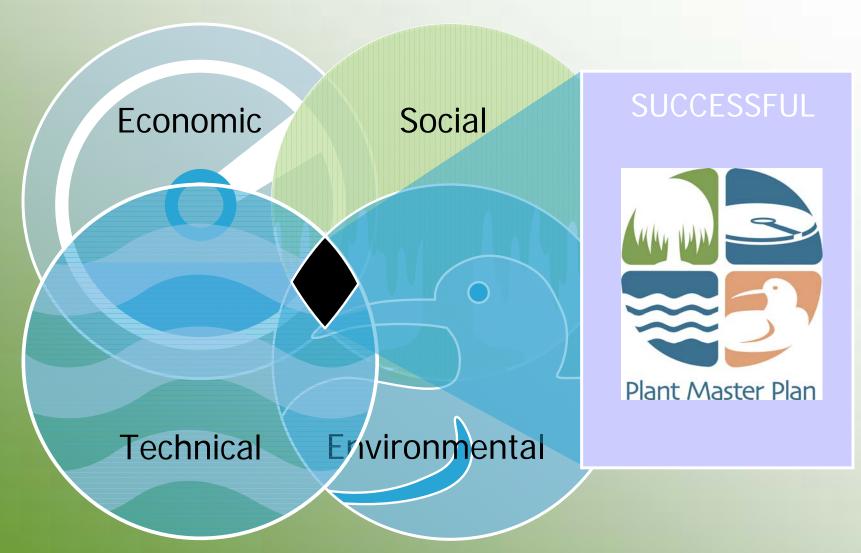
- 30-year planning document for the Plant's facilities, operations, and land use
- Carollo Engineers is lead consultant for the 3-year contract
- Final products include:
 - 30-year CIP
 - Buffer Lands Plan
 - Staffing Plan
 - Programmatic EIR/EIS

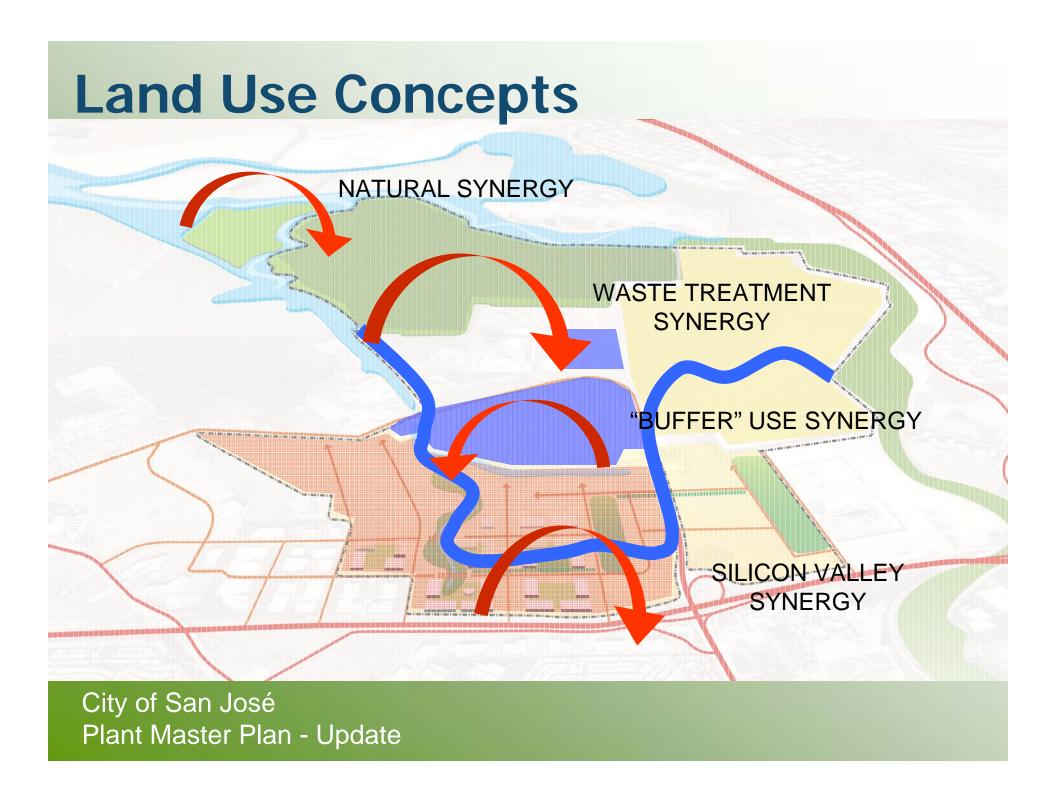


Plant Master Plan must address four major drivers:

- Aging Infrastructure
- Population Growth
- Regulations
- Community Values

"TRIPLE PLUS BOTTOM LINE"











Knitting the Area Together



Bright Water Waste Water Treatment Facility, Seattle

Outreach and Engagement







Technical Workshop UV Disinfection Algal Turf Scrubber

Data Collection and Benchmarking



Current Solar Drying Beds ~800 acres

Land Use Workshop







Plant Master Plan: Next Steps

- Technical, Land Use Workshops
- Community Meetings and Stakeholder Engagement
- Broad Alternatives Development in 2009



Plant Master Plan: Contacts

Kirsten Struve, Project Manager 408-945-5180 kirsten.struve@sanjoseca.gov Matt Krupp, Planner 408-945-5182 matt.krupp@sanjoseca.gov

www.sanjoseca.gov/esd/plantmasterplan

Bruce Frisbey, CAG Liaison 408-975-2542

bruce.frisbey@sanjoseca.gov

Cheryl Wessling, Marketing

408-975-2552 cheryl.wessling@sanjoseca.gov

