

# Factors Influencing Breeding Waterbird Use of Islands in San Francisco Bay



### Alex Hartman, Josh Ackerman, and Mark Herzog

U.S. Geological Survey, Western Ecological Research Center, Dixon Field Station, Dixon, California

### John Takekawa and Lacy Smith


U.S. Geological Survey, Western Ecological Research Center, San Francisco Estuary Field Station, Vallejo, California

# **Breeding Waterbirds of San Francisco Bay**

- 4,000 American Avocets
- 1,000 Black-necked Stilts
- 3,000 Forster's Terns
- 50,000 California Gulls

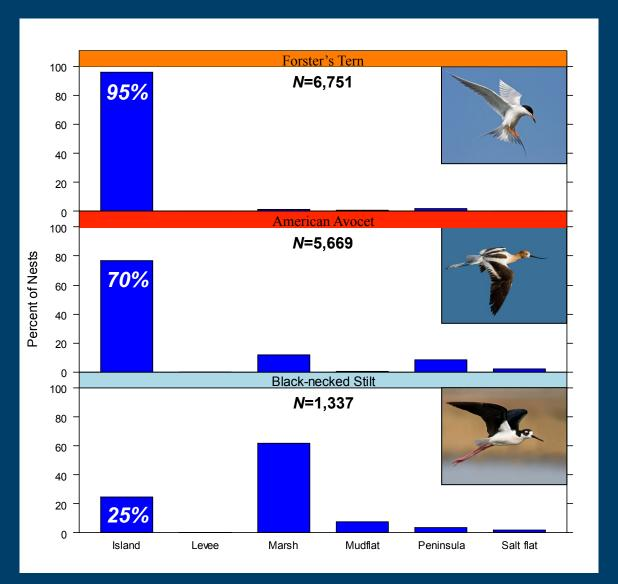
### Other species:

- Caspian Terns
- Double-crested Cormorants
- Black Skimmers
- Snowy Plovers
- California Least Terns
- Waterfowl
- Songbirds
- Rails





# **Most Nests Are On Islands**





# What Makes Good Island Nesting Habitat?

### 3 Spatial Scales

- Pond-level
  - Number of Islands per Pond
  - Location of Islands within Ponds
- Island-level
  - Island size
  - Island shape (linear vs. round)
- Nest site-level
  - Topography
  - Elevation
  - Vegetation

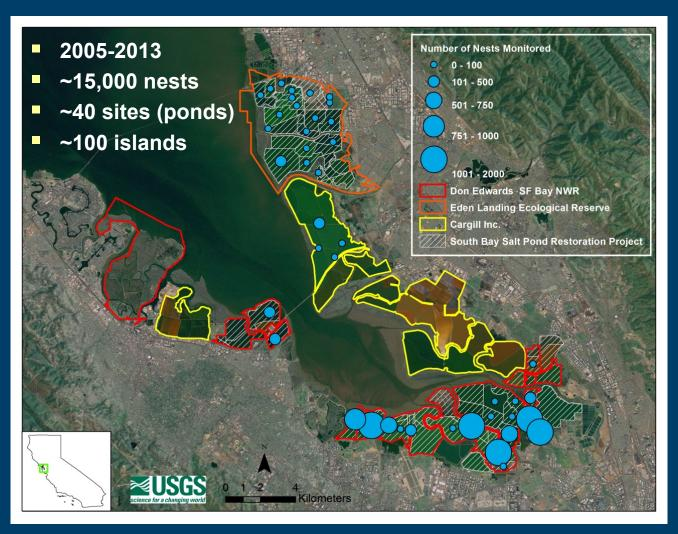
### 2 Waterbird Metrics

- Nest abundance
- Nest success





# **Historic Nest Monitoring Dataset**





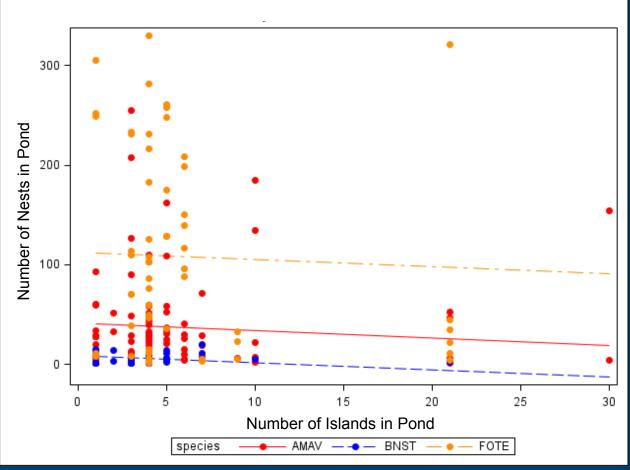
# Nest Abundance in a Pond Unrelated to the Number of Islands in a Pond



### Pond-level

- Islands per Pond
- Island Location

- Island size
- Island shape





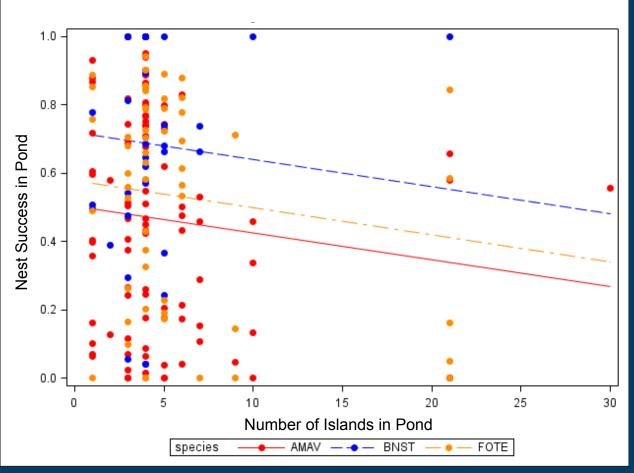
# Nest Success is Unrelated to the Number of Islands in a Pond



### **Pond-level**

- Islands per Pond
- Island Location

- Island size
- Island shape





# All your eggs (islands) in one basket (pond)

 Islands in multiple ponds may provide waterbirds with alternative nesting sites





Ackerman, J. T., M. P. Herzog, G. Herring, C. A. Hartman, J. Bluso-Demers, and C. Robinson-Nilsen. 2013. Impact of salt pond restoration on California Gull displacement and predation on breeding waterbirds. Report prepared for the South Bay Salt Pond Restoration Project and Resources Legacy Fund, 83 pp.

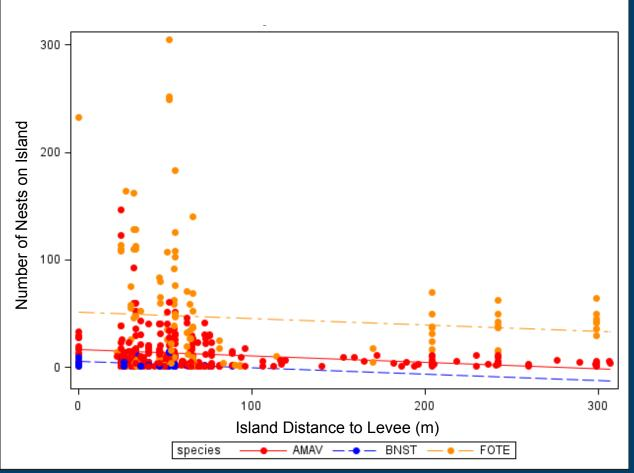
### **Nest Abundance Greater on Islands Near Levees**



### **Pond-level**

- Islands per Pond
- Island Location

- Island size
- Island shape





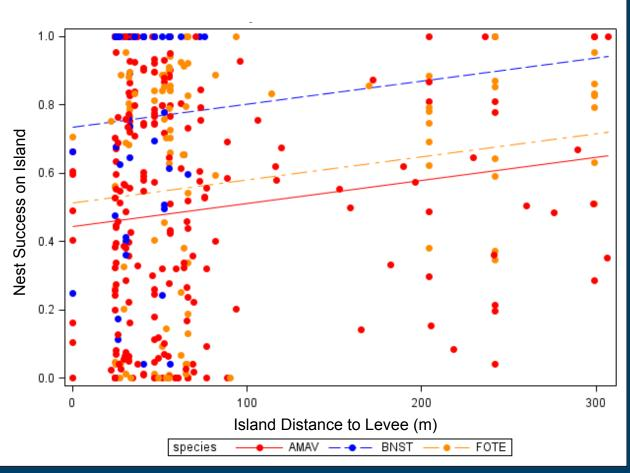
# Nest Success is Greater On Islands Further from Levee



### **Pond-level**

- Islands per Pond
- Island Location

- Island size
- Island shape





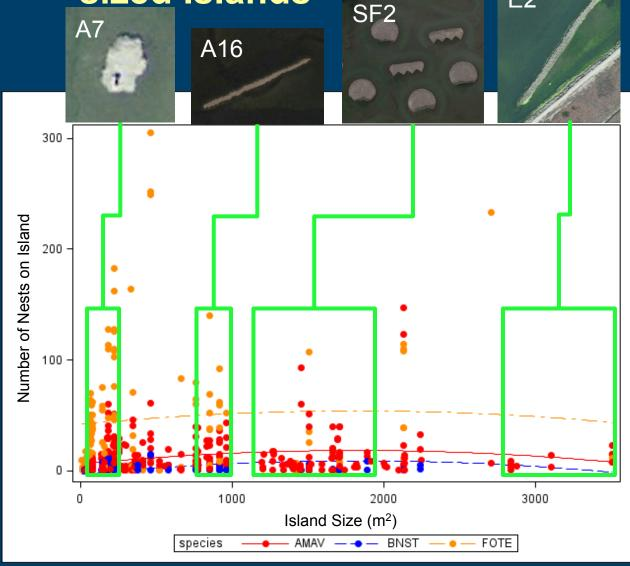
# Nest Abundance Greatest on Small- to Mediumsized Islands



### **Pond-level**

- Islands per Pond
- Island Location

- Island size
- Island shape





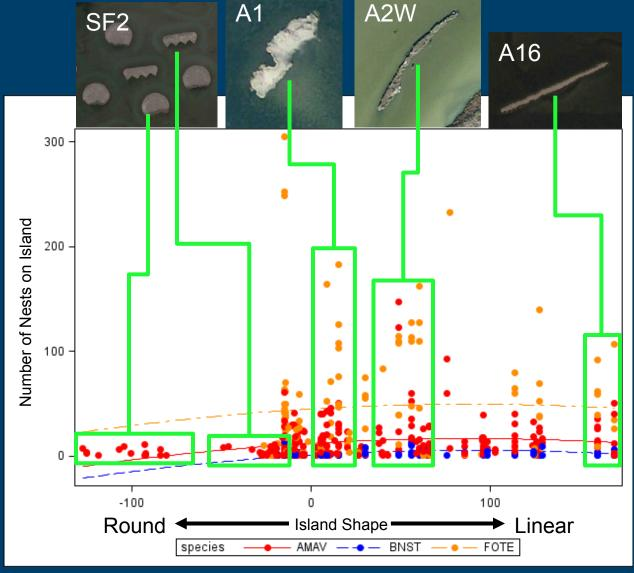
# **Nest Abundance is Greater on Linear Islands**



### **Pond-level**

- Islands per Pond
- Island Location

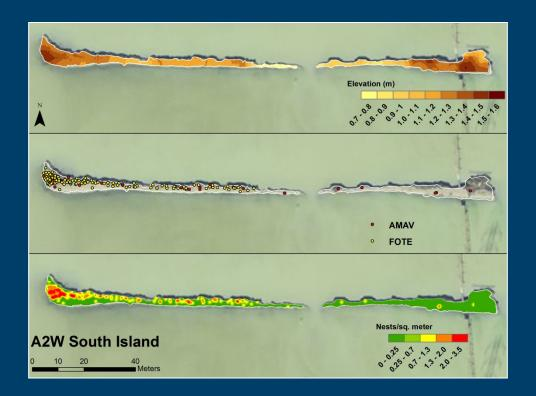
- Island size
- Island shape





# **Nest site-level**

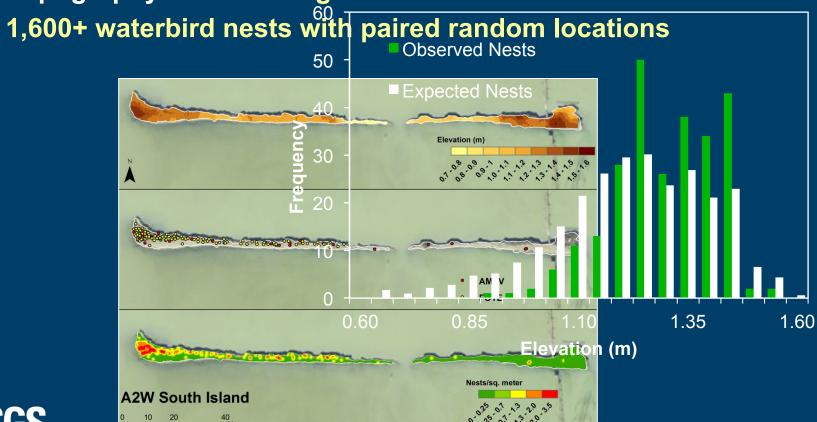
- **2011-2012**
- Real-time kinetics (RTK) GPS (1cm accuracy)
  - Topography of 30 nesting islands
  - 1,600+ waterbird nests with paired random locations





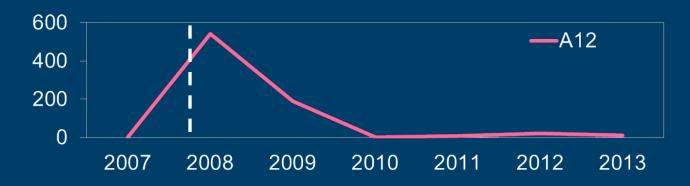
## **Nest site-level**

- **2011-2012**
- Real-time kinetics (RTK) GPS (1cm accuracy)
  - Topography of 30 nesting islands





# **Long-term Monitoring of Waterbird Nesting**



# Number of nests



# Recipe for Island Nesting Habitat

- Spread out islands among more ponds: 3-5 islands per pond, 30 built in SF2
- Place islands away from levee boundaries
- Small- to medium-sized islands (<2 ha), SF2 or smaller
- Linear islands better than round islands, SF2 too round
- Long-term nest monitoring is critical, SF2 nests tapered off





# Acknowledgments

### **Funding**

- Resources Legacy Fund
- Coastal Conservancy
- CALFED Ecosystem Restoration Program
- US Geological Survey



### Support

- Don Edwards San Francisco Bay National Wildlife Refuge
- South Bay Salt Pond Restoration Project
- Eden Landing Ecological Reserve
- Napa-Sonoma Marshes Wildlife Area
- San Francisco Bay Bird Observatory





# **Nest-level Scale**

