
# South San Francisco Bay Shoreline Study Project Update





# Current Study Timeline



# Flood Risk Management (FRM)

# Project Area



### Alviso to Artesian – Alignment 1



# Alviso to Artesian – Alignment 2



# Alviso to Artesian – Alignment 3



### Artesian to Coyote – Alignment 1

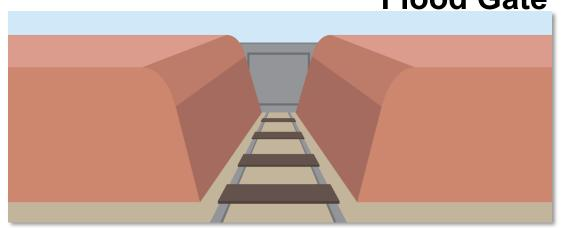


### Artesian to Coyote – Alignment 2




# Railroad Crossing – Two Closure Options

#### **Flood Gate**



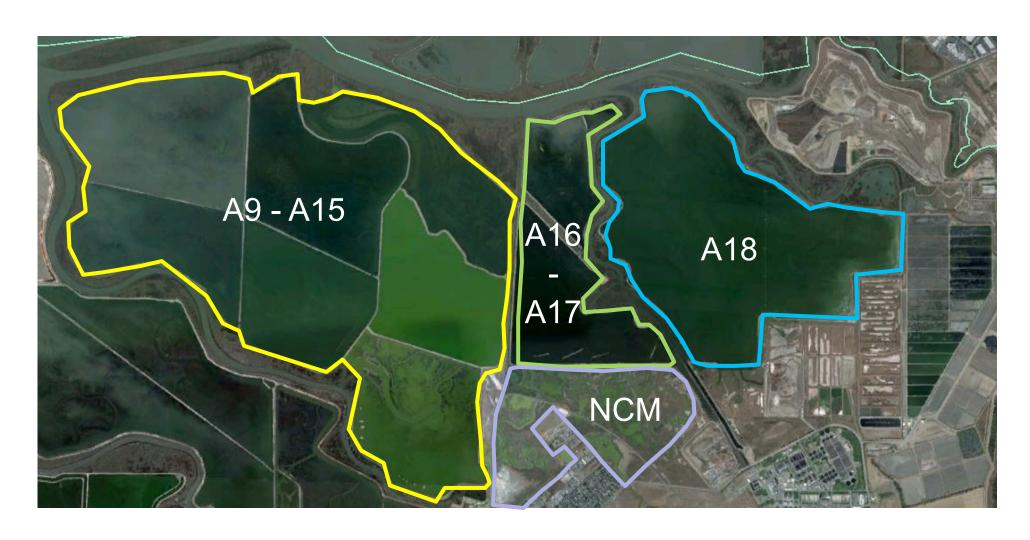


#### **Raised Railroad**



# **Ecosystem Restoration**

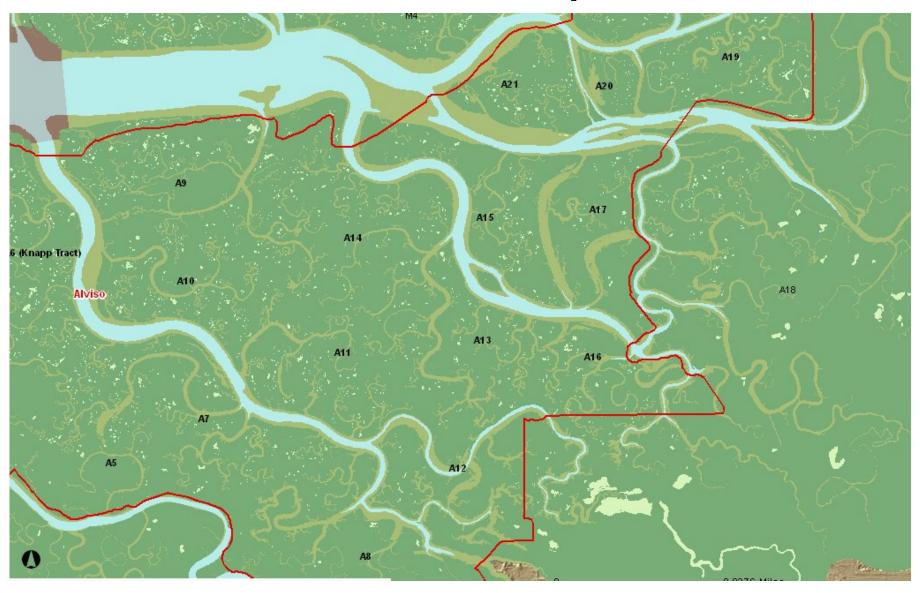
# **Alviso Ponds Restoration**



#### Year 2017



# Historic Landscape -1850



#### Year 2017











Shoreline Study Questions?

http://www.southbayshoreline.org/

Caleb Conn, USACE

Caleb.B.Conn@usace.army.mil 415-503-6849

Brenda Buxton, Coastal Conservancy bbuxton@scc.ca.gov 510-286-0753

Al Gurevich, Santa Clara Valley Water District AGurevich@valleywater.org 408-265-2607 x2018